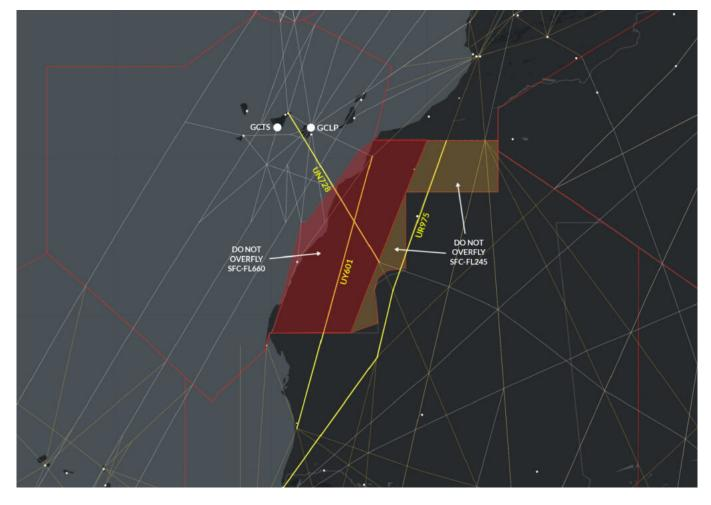
# **Western Sahara Airspace Update**

Chris Shieff 4 May, 2021

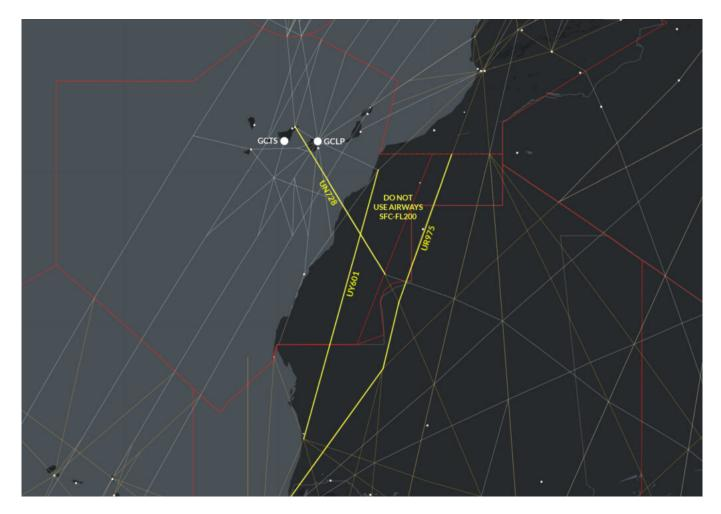


On May 4, the GCCC/Canarias FIR **updated their airspace warning** for Western Sahara, due to the ongoing conflict there.

Previously, they said that aircraft overflights should be completely avoided in the eastern part of the country (i.e. airways UY601 and UN728), and should not be below FL245 in the western part. Here's how that looked:



However, the **updated warning** issued on May 4 simply advises operators to **avoid using the airways over Western Sahara below FL200**:



# Here's the Notam:

GCCC B3323/21 - OPERATORS ARE REQUESTED TO EXERCISE PARTICULAR CAUTION DURING FLIGHT OPERATIONS IN WESTERN SAHARA AS PART OF FIR CANARIAS. IT IS RECOMMENDED TO AVOID OVERFLIGHT AT FLIGHT LEVELS BELOW FL200 ON THE FOLLOWING ROUTES: UY601, UN728 AND UT975.

04 MAY 08:53 2021 UNTIL 04 JUN 23:59 2021 ESTIMATED.

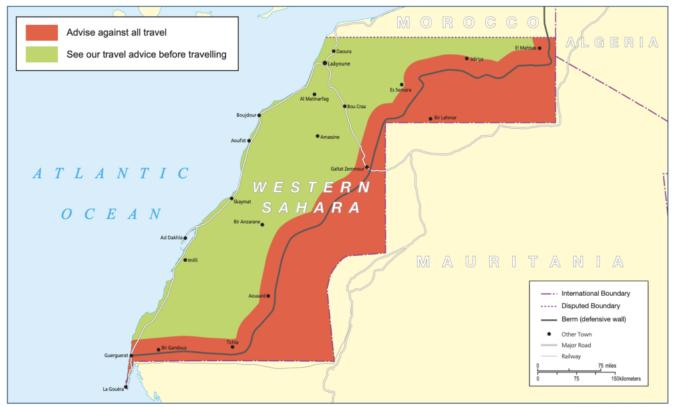
CREATED: 04 MAY 08:54 2021

Still, not much of a warning. What's really important is exactly what is missing: why.

The answer: Because the airways are over an active conflict zone, with a known threat of anti-aircraft fire.

Western Sahara is effectively divided straight down the middle, literally by a wall. Morocco controls one side, while the region's independence movement (the Polisario) controls the other. In Nov 2020, the Polisario declared war on Morocco.

# **Western Sahara: Travel Advice**



Please note Briefing Maps are not to taken as necessarily representing the views of the UK government on boundaries or political status. This map has been designed for briefing purposes only and should not be used for determining the precise location of places or features, or considered an authority or the delimitation of international boundaries or on the spelling of place and feature names.

#### Why do they want to fight?

The two have never gotten along. **The Polisario want independence** and were at war with the Moroccan Government for a very long time, until a fragile ceasefire agreement in 1991. Since then there has always been tension.

In early Nov 2020, a Polisario protest blocked a whole bunch of Moroccan truck drivers at the border with Mauritania, shutting down an essential route that connects Morocco to the rest of Sub-Saharan Africa. Morocco weren't happy, and **breached the ceasefire agreement** by sending forces into the demilitarized zone to remove them.

The Polisario immediately declared war on Morocco, and clashes began straight away.

# Why does it matter?

The FAA were onto it when they immediately carried out a risk assessment and published a notice. The big deal is that the Polisario are likely to have access to **anti-aircraft weaponry** left over from the previous war. This includes man-portable air defence systems (MANPADS) and surface-to-air missiles. The FAA think these weapons pose **a risk to aircraft as high as 12,000 feet.** 



Example of a MANPAD system in action.

To make matters worse, they are suspicious that Morocco are flying drones over their territory – something that has been denied by Morocco. It wouldn't be the first time an aircraft has been shot down there either – **the Polisario downed two DC-7 airliners** with missiles back in 1988.

# What about airspace?

The sky over Western Sahara airspace is split between two FIRs -GCCC/Canarias and GOOO/Dakar. If the conflict escalates further, this is likely to complicate things.

So far there has been only one warning from the Canarias side – the NOTAM above. **Nothing from Dakar yet.** 

There are currently **three major airways** affected. Two of them (UY601 and UT975) run the length of the region in a south westerly direction – likely to be used by aircraft transiting some routes between **Europe and South America.** The other airway, UN728 is a direct track from the coast to **GCTS/Tenerife** which may be used by smaller aircraft or those doing tech stops in the **Canary Islands.** 

So if you're planning flights to the Canaries, or overflying central Africa, pay close attention to the risks involved. Continue to monitor Safeairspace.net as the situation develops.